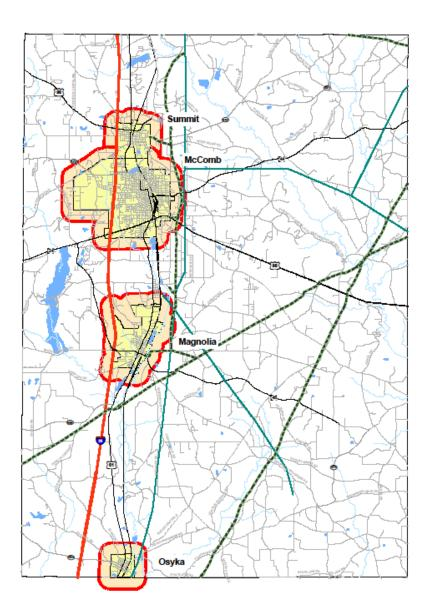
Pike County, Mississippi Wildfire Protection Plan



September, 2009

Prepared by the Southwest Mississippi Planning and Development District with Funding Provided by the Mississippi Forestry Commission

## **Table of Contents**

List of Maps	2
List of Charts	3
Introduction	4
Area Description	5
Emergency Preparedness	6
Mapping	8
Database Analysis	10
County Risk Assessment	10
Strategic Goals of the County Wildfire Protection Plan	14
Mitigation Projects and Structure Ignitability Recommendations	14
Action Plan and Assessment Strategy	17
Potential Funding Sources	20
References	22
Project Contact Information	23
Project Maps	
Project Charts	

### List of Maps

- 1. Base Map
- 2. Wildfires by Fiscal Year
- 3. Wildfire Occurrence Hotspots
- 4. Debris Burning Fires
- 5. Incendiary Fires
- 6. Fires By Fire Response Area
- 7. Risk Assessment Ratings
- 8. Fires By Cause
- 9. Incendiary and Debris Burning Wildfires by Day of Week
- 10. Incendiary and Debris Burning Wildfires by Month
- 11. Wildfires by Day of Month
- 12. Wildfires by Months
- 13. Wildfires by Hour of Day
- 14. Wildfires by Day of Week

# List of Charts

- 1) Wildfires by Fiscal Year
- 2) Wildfires by Cause
- 3) Incendiary and Debris Burning Wildfires by Day of Week
- 4) Incendiary and Debris Burning Wildfires by Month
- 5) Wildfires by Day of Month
- 6) Wildfires by Months
- 7) Wildfires by Hour of Day
- 8) Wildfires by Day of Week

#### Introduction

The <u>Mississippi Forestry Commission (MFC) contracted with the Mississippi</u> Association of Planning and Development Districts to prepare <u>County Wildfire</u> <u>Protection Plans (CWPP) for selected counties in Mississippi. MFC was mandated by</u> the Mississippi Legislature in 1926 to protect the state's forestland. At that time wildfires were destroying more than 5 million acres of timberland each year. Since 1926, great progress has been made in wildfire prevention, detection, and suppression. However, wildfires are still a substantial threat to Mississippi forestlands. On average, there are about 5,000 wildfires a year in Mississippi burning over 60,000 acres (Source: Mississippi Forestry Commission). This plan is an effort to identify critical facilities and other man-made structures and assess the risk to these facilities and structures posed by wildfires. The capability of the county to respond to wildfire emergencies will also be assessed. And finally, mitigation measures will be proposed to reduce the vulnerability of the critical facilities and other man-made facilities to the wildfire risks.

The <u>W</u>ildland-<u>U</u>rban Interface (WUI), where structures and other developments merge with undeveloped forestland, can create one of the most dangerous and complex situations for firefighters. The WUI zone can pose a significant risk to communities in the event of a large-scale wildfire. A CWPP can reduce the potential for loss in the event of a wildfire by identifying priorities for the protection of life, property and critical infrastructure within the WUI.

Historical wildfire occurrence information for the fiscal years 2002 – 2007 from the MFC, information from the county emergency manager, and data on the fire fighting capabilities of the county and the volunteer fire departments from the county fire coordinator was collected. These individuals formed the Steering Committee which helped compile the data presented in this plan.

The Plan includes several components: a County Risk Assessment, a fire cause analysis, a Mitigation Projects List, Structure Ignitability Recommendations, an Action Plan and Assessment Strategy and Geographic Information System produced maps. It is the intent of the Steering Committee that this plan will be utilized to guide development and educate landowners, as well as address and then treat at-risk wildfire areas within the county. This plan was developed with an effort toward consistency with the Healthy Forest Restoration Act of 2003, the county's Hazard Mitigation Plan and the Comprehensive Emergency Management Plan.

#### **Area Description**

Pike County is located along Interstate 55 in southwestern Mississippi. The county seat of Magnolia is located approximately 75 miles south of Jackson. The year 2007 population according to the U.S. Census Bureau was 39,840 and there were 17,296 housing units. Pike County has a total area of 409 square miles. This yields a population density of approximately 97 persons per square mile and a housing unit density of nearly 42 housing units per square mile.

Magnolia, is one of four incorporated municipalities in the county, Summit, McComb, and Osyka are the other three. The total U.S. Census Bureau year 2000 population of persons living in town was 17,317, over 43 percent of the population, Other notable small, rural communities in the county are Fernwood, Pricedale, and Friendship.

Geographically, Pike County is characterized by broad rolling uplands and somewhat wide, flat creek bottoms. The Bogue Chitto River is the principle drainage although there are numersous smaller streams. Upland areas are comprised of low fertility sandy clay soils while the bottomlands have more fertile sandy loam soils. The uplands are particularly well-suited to growing timber while the bottomlands are often used for agricultural purposes if they are dry enough. Within Pike County, approximately 185,404 acres (71 percent) of the land area is forestland. Pine forest or mixed pine/hardwood forest make up around 58 percent of the forest (108,800 acres). This is a very important statistic since wildfires pose the highest risk in forestlands with a pine component.

The climate of Pike County is mild with mean annual temperatures in the upper 60's, ranging from an average low temperature of 34 degrees F. in January to an average high of 92 degrees F. in August. Rainfall averages 5.5 inches per month with the majority of the accumulation from December through March and the lowest monthly totals in October. County wind speeds are generally less than 10 miles per hour, but often increase during storms. Thunderstorms occur frequently and are sometimes accompanied by strong to severe winds, including tornadoes.

Because of relatively high annual precipitation amounts, Pike County is not usually prone to property-damaging wildfires. However, occasional drought-like conditions prompt fire service officials to issue bans against burning, and encroachment of urban development into rural forested areas becomes more of a concern.

Most of the wildfires that occur in Pike County are caused by incendiaries (intentionally set) or debris burning (a person typically tries to burn a pile of leaves or other debris in his yard and the fire escapes). Debris burning and incendiary causes

together account for over 87 percent of the wildfires during the five year period covered by this plan.

### **Emergency Preparedness**

Pike County is divided into six rural fire response areas covering the unincorporated portions of the county. These districts/response areas are manned by volunteers who act as first responders to the fires within the county. All Fire Response Areas within the county are listed in the table below.

Fire Response Area	Fire Department	Station Location(s)
Summit	Summit VFD	705 Laurel St
		Summit, MS 39666
Friendship	Friendship VFD	1054 Friendship Circle
		McComb, MS
Sunnyhill	Sunnthill VFD	2136 Magnolia- Pisgah Rd
		McComb, MS
Sunnyhill	Sunnyhill VFD	Hwy 48
		McComb, MS
Fernwood	Fernwood VFD	1096 Gogwood Dr
		Fernwood, MS
Progress	Progress VFD	1005 Magnolia Progress Rd
		Magnolia, MS
Progress	Progress VFD	Love Creek Dr
		Magnolia, Ms
Osyka	Osyka VFD	103 E Railroad Ave
		Osyka, MS

Emergency preparedness for each of the county volunteer fire departments was reviewed as a part of this planning process. Based on information provided by the Pike County Emergency Management Agency, this assessment involved factors such as equipment availability and age, public protection classification and manpower. Mutual aid agreements exist between all of the fire departments within the county, and many grants have been utilized over the years to obtain needed equipment. Fire Districts and municipalities in the State of Mississippi receive a public protection classification through the Mississippi State Rating Bureau (MSRB). This classification is the basis for determining the fire insurance rating for each district. The Fire Districts within Pike County are listed below with the corresponding MSRB classification: Mississippi State Rating Bureau Public Protection Classification List

District	Class
Summit VFD	7
Friendship VFD	10
Sunnyhill VFD	10
Fernwood	8
Progress VFD	10
Osyka VFD	10

The departments are well-equipped and able to respond to the needs of the areas they serve, considering the resources that are available. However, Steering Committee members did identify improvements that could be made to provide better service within the districts.

Many persons still must seek employment in nearby cities and counties. For this reason, many volunteer firefighters must commute to work outside of their fire districts. This increases response time and decreases the number of firefighters that are able to respond to a call, especially during the day. Although the number of volunteers may vary somewhat in each district, countywide there are approximately 140 volunteers and according to the county fire coordinator, adequate staffing of the VFD's is not a problem.

There are many cases when it is necessary for Pike County volunteer firefighters to work side-by-side with the Mississippi Forestry Commission. This has been a successful relationship resulting in improved protection of land area within Pike County. It has been suggested that to keep the line of communication open regarding firefighting roles and responsibilities that both agencies begin to meet on a biannual basis. These meetings would allow inter-agency concerns to be addressed as well as to provide training opportunities and project coordination.

In addition to the current MSRB Rating and manpower issues, equipment status has been assessed. The departments utilize a variety of large fire-fighting equipment and generally feel they are adequately equipped. The principle equipment need identified by the county fire coordinator was the need for upgrading the rolling stock and increasing the inventory to help bring down the MSRB rating. Better equipment will not only result in better emergency preparedness but may also affect the insurance ratings of the homeowners. Departments are required to have a Class A Pumper in order to receive a Class 8 rating.

Woodland fires are controlled by rural firefighting departments and/or MFC personnel. During fiscal years 2002 - 2007 Pike County experienced 385 wildfires, with the most wildfires, 132, occurring in Fiscal Year 2006. It is the threat of the spread of rural wildfires to the urban fringe that poses the greatest concern. Mitigation measures such as prescribed burns, training and equipping firefighters, and public education on fire protection and Firewise strategies all help to control the risk to life and property.

While climate conditions and debris can cause ignitability, certain industrial operations and facilities can also raise the threat of fire. These include the storage and/or transportation of flammable, toxic, and/or explosive materials. Pike County has several facilities which involve storage and transport of highly flammable petroleum products. If an incident were to occur, Volunteer Fire Departments would be first responders.

### Mapping

The Pike County Wildfire Protection Plan contains fourteen maps and eight charts created by the <u>Southwest Mississippi Planning</u> and <u>Development District</u> (SMPDD) Geographic Information System Department. These maps were created for planning purposes to aid in the assessment of county wildfire occurrence and emergency preparedness.

The county-wide base map provides a graphic baseline of infrastructure, roadways, inhabited areas, areas of community importance and a WUI designation. Although 57 percent of county residents live outside of the towns, they are very evenly spread over the landscape. It is difficult to identify urban concentrations in rural areas. For this reason the WUI was set at ½-mile from existing municipal boundaries in accordance with the Healthy Forests Restoration Act of 2003.

The MFC collects and compiles an extensive database pertaining to wildfires to which they respond. This plan used wildfire occurrences from the five fiscal years - 2002 through 2007. The database items used in the analysis and mapping include:

- 1. Latitude/Longitude (wildfire location in degree coordinates)
- 2. Cause of Fire (one of ten MFC defined causes)
- 3. Fiscal Year (fiscal year in which each wildfire occurred)
- 4. Month (the month in which each wildfire occurred)
- 5. Day of Month (the day date on which each wildfire occurred)
- 6. Day of Week (the day of week on which each wildfire occurred)
- 7. Time of Day (the actual time an MFC crew was dispatched to suppress the

#### wildfire)

Using the latitude and longitude coordinates, spatial points were created for each wildfire so they could be mapped. Various symbologies could then be used to represent the different data categories. For instance, a map depicting wildfire causes would illustrate each wildfire location with one of ten unique symbols for the ten defined causes. By including base geography such as county and town boundaries, roads, and water features, a person could quickly scan the map and see geographically where wildfires of certain causes were occurring. A complete listing of the maps produced for this report can be found in the 'List of Maps' and are presented at the end of this document.

The Risk Assessment Map graphically reflects the results of the Risk Assessment portion of the County Wildfire Protection Plan process. The risk assessment process is explained in detail below. The resulting map reflects the infrastructure, roadways, municipalities and areas of community importance found on the base map. The Steering Committee assigned a risk rating to each of these attributes by considering available fuel load, frequency of wildfire occurrence, vulnerability of development and infrastructure, and emergency preparedness. These ratings were then displayed in map form to better enable review and assessment of the entire county.

Several fire occurrence maps were created from data collected from the Mississippi Forestry Commission (MFC). Through the use of the SWMPDD Geographic Information System, all fires tracked for years 2002-2007, by the MFC are reflected on the Pike County Fire Occurrences Fy2002-FY2007 map. When these data are mapped, it becomes apparent that there are specific geographic areas where there is a high occurrence of wildfire. The fire occurrence maps were utilized in the Risk Assessment portion of the CWPP and as a valuable reference during the process of formulating mitigation projects and action items.

The High Occurrence Wildfire Areas are based on a computer calculation used to determine density and distribution by comparing each fire occurrence to its surrounding neighbors. The resulting calculation was then separated into five classes to isolate areas with higher density. According to MFC wildfire data, of the 385 wildfires which occurred in Pike County during the study period, 181 or 47 percent, were caused by debris burning and 156 or 41 percent were caused by incendiaries (arson). Debris burning and incendiary causes together account for 337 or 87 percent of the wildfires during this period. The map of Incendiary fires reflects the geographic distribution of these fires throughout the county.

The Pike County Fires By Fire Response Area map reflects the county volunteer fire department response areas, volunteer fire station locations and all wildfires 2002-2007. This map will aid in the assessment of numbers of fires and their general location within each district.

### **Database Analysis**

The analysis portion of the plan uses the same database described in the preceding section. Analysis was done using MicroSoft Access and Excel. Analytical results are presented in various types of charts produced with MicroSoft Excel. A complete listing of the charts produced for this report can be found in the 'List of Charts'. All charts are presented as a group immediately after this section.

Analysis of the database revealed that Pike County experienced 385 wildfires during the five year period, with the most wildfires, 132, occurring in Fiscal Year 2006. Chronologically, most wildfires occurred during the third fiscal quarter (January through March). During the five year period, 178 or 46 percent of the wildfires occurred in these months. The second fiscal quarter (October through December) experienced the second largest instance of wildfire occurrence at 126 wildfires or 33 percent. Analyzing day of month of wildfire occurrence, no discernable pattern was recognizable with wildfires occurring equivalently throughout the month. Wildfire occurrence by day of week revealed that the most wildfires during this five year span ignited on Thursdays, 73, followed closely by 66 on Mondays. The least occurred on Wednesdays ,44, and Sundays, 45. Further analysis of the cause of these wildfires cross referenced by the day of week revealed that most debris burning wildfires take place on Thursdays and Saturdays, while incendiary fires happened least frequently on Tuesdays and Fridays and more frequently on Mondays and Thursdays.

Since debris burning and incendiary causes account for over 87 percent of the wildfire occurrences during the five year period, further analysis was conducted. Cross referencing these two causes with month revealed that the comparative numbers of debris burning and incendiary wildfires generally varied depending on the time of year. The number of wildfires caused by debris burning exceeded the number caused by incendiary in all but three months, February, April, and December.

### **County Risk Assessment**

Through the County Risk Assessment, fuel hazards, frequency of wildfire occurrence and vulnerability of facilities and infrastructure were all considered to compile the following list of areas outside the WUI that are at risk from wildfire.

The Steering Committee attempted to identify large facilities that may be at risk from wildfires due to their location, function, or potential impact to the community if damaged or lost to wildfire. Once identified, these at-risk areas were prioritized to enable available

financial and human resources to be concentrated on specific mitigation projects in the future.

For the purposes of this exercise, these areas were rated from low to high. Areas receiving the highest rating pose an increased risk due to their function, amount of nearby fuel load or likelihood to cause significant community impact in the event of damage or loss due to a wildfire. Mitigation projects for the at-risk areas include a wide array of activities. Removal or reduction in fuel load may be suggested for some areas with a public awareness campaign suggested for others.

#### Rating Key



#### Critical Infrastructure and Facilities

Water tanks

The various water towers and stand pipes located throughout the county were rated as low risk. These structures have a low ignitability potential and are well maintained by the individual water associations.

**Electric Substation** 



Electric substations are critical to maintaining the flow of electricity in the county. The individual electric companies should examine each site to insure that adequate greenspace has been provided around each site.

Cell Towers

The various cell towers located throughout the county were rated as low. These structures have a low ignitability potential and are well maintained by the individual cell phone companies.

North Pike Elementary School

This county school is located in rural Pike County east of Summit. The facility was given a medium - high rating because it is in a high fire occurrence area and while they have sufficient surrounding green space, the concentration of children is at risk from smoke.

North Pike Middle School

This county school is also located in rural Pike County east of Summit. The facility was given a medium –high rating because it is in a moderate - medium fire occurrence area and while they have sufficient surrounding green space, the concentration of children is at risk from smoke.

North Pike High School

This county school is also located in rural Pike County east of Summit. The facility was given a medium - high rating because it is in a high fire occurrence area and while they have sufficient surrounding green space, the concentration of children is at risk from smoke.

North Pike School District

The school district main office is located adjacent to the high school. The facility was given a medium rating because it is in a high fire occurrence area and they have sufficient surrounding green space.

Southwest Mississippi Community College



This public community college is located in rural Pike County east of Summit. The facility was given a high rating because it is in a high fire occurrence area and the campus has numerous stands of pine trees of all ages and sizes, and while they have adequate surrounding green space in most areas of campus, the concentration of children is at risk from smoke.

Pike County District Barns

The county barns are located at strategic points around the county. These facilities were given a medium high rating because they generally house flammable materials and have insufficient surrounding green space. Also, these facilities serve as staging points for county response efforts during normal days as well as emergencies.

Interstate 55 and US Highway 98

These highways are major thoroughfares running north/south and east/west through Pike County. Access to medical facilities as well as major retail centers depends on these routes. These highways both pass through medium and high fire occurrence areas and are rated Medium due to smoke risk. During a wildfire event, smoke may render a road impassable due to greatly reduced visibility.

Pike – Metro Airport



These moderately busy small airport provides Pike County with a dynamic travel capability. It is located in a moderate to medium fire occurrence areas and are rated Medium due to smoke risk. During a wildfire event, smoke may render the facility unuseable due to greatly reduced visibility.

**Pinehurst Subdivision** 



This upscale subdivision is in the WUI on the southwest side of McComb. Very little land clearing was done prior to construction and narrow roads make access difficult. It is located in a medium fire occurrence area and is rated High.

Dixie Springs Subdivision



This upscale subdivision is located just east of U.S. Highway 51 a few miles north of Summit . Very little land clearing was done prior to construction and narrow roads make access difficult. It is located in a low to moderate fire occurrence area and is rated High.

Sanderson Farms

This is a large employer in the county and is therefore critical to the functioning of the county. The mill is generally surrounded by sufficient greenspace but the company should review especially the south and east sides of the facility. The mill is located in a moderate to medium fire occurrence area and is vulnerable to smoke so it was given a risk rating of medium-high.

Vulnerable Facilities

Denberry Resources

This company is using carbon dioxide injection to recover more oil from this older oil field west of New Hebron. Although well maintained by the company, the inherent

dangers in this type of endeavor and the fact that it is located in a moderate to medium fire occurrence area led to a high rating.

## Strategic Goals of the County Wildfire Protection Plan

At the beginning of the planning process, the CWPP Steering Committee identified several goals. These goals were set to provide a common vision during the process and to identify specific results to be obtained upon completion of the final document.

- 1. Define the Wildland-Urban Interface (WUI) for Pike County
- 2. Identify and prioritize high-risk areas within the WUI
- 3. Identify treatment methods for prioritized high-risk areas
- 4. Provide recommendations to reduce structure ignitability
- 5. Improve resources for volunteer fire departments
  Better equipment for better insurance ratings
  More personnel to improve fire delivery system, insurance ratings, and to assist in coordinating efforts of the volunteer fire departments
- 6. Educate the public on fire prevention
- Identify strategies to strengthen existing and encourage increased collaboration between the Pike County Emergency Management Agency and the Mississippi Forestry Commission
- 8. Identify strategies to lower insurance ratings in the fire districts
- 9. Increase the number of fire hydrants near at risk structures

### Mitigation Projects and Structure Ignitability Recommendations

Through the Community Risk Assessment several areas for improvement were identified. Mitigation projects for the at-risk areas may involve removal or reduction in fuel load for some, a public awareness campaign for others, or a combination approach.

No specific treatment projects for most of Critical Infrastructure sites were identified or found to be necessary at this time. These sites are generally well maintained and have moderate to low ignitability potential. However, installation of fire hydrants, more fire extinguishers, and increasing the surrounding green space at the five District Barns would lower their risk rating. The two sites identified as Vulnerable Facilities were found to need no specific treatments at this time. Education of citizens residing near these facilities is recommended.

Mitigation projects for High Occurrence Wildfire Areas include a community outreach and education program involving the identification and prosecution of arsonists. County law enforcement personnel should strictly enforce burn bans and issue tickets for careless burning. The Steering Committee also identified the need for these areas to be revisited in the future for creation and implementation of other mitigation projects.

#### Mitigation Projects

- 1. Establish an outreach program involving education of residents living near vulnerable facilities
- 2. Establish a community outreach and education program involving identification and prosecution of arsonists and safe methods of debris burning for residents of high fire occurrence areas
- Increase county law enforcement presence in high fire occurrence areas and investigate all fires and issue tickets for violations of burn bans and careless burning
- 4. Install fire hydrants near the five District Barns, purchase more fire extinguishers for these facilities, and work to increase the surrounding green space.

In addition to mitigation projects, structure ignitability recommendations can be formulated and then distributed to homeowners. These recommendations, as condensed from information found at www.firewise.org, are steps that property owners can take to improve the protection and survivability of a structure in the event of a wildfire.

1. Maintain minimum distance between structures as recommended by the National Fire Protection Association

- 2. Maintain a minimum radii of outside edge at dead end turnaround circle of 45 feet to provide for emergency vehicles on both surface ditch and curb/gutter roadways
- 3. Maintain minimum width standards for subdivision roads and access roads to individual homes per pending subdivision regulations
  - Min. width of surface ditch roadway with *local* designation: 28 ft.
  - Min. width of surface ditch roadway with *collector* designation: 34 ft.
  - Min. width of curb and gutter streets with *local* designation: 27 ft.
  - Min. width of curb and gutter streets with *collector* designation: 33 ft.

#### Structure Ignitability Recommendations - County

- ✓ Develop a homeowner education program
- ✓ Discourage homeowners from piling debris near homes or other structures that are easily flammable
- ✓ Encourage pumping station and electrical substation owners to create a 30-50 foot wide buffer strip around the facilities
- ✓ Establish a green space around each of the five District Barns

#### Structure Ignitability Recommendations – Landowners

- ✓ Provide a clearing of at least 30 feet around structure for firefighting equipment access
- ✓ Space trees at recommended distances
- ✓ Remove "ladder fuels" that can link grasses to tree tops
- ✓ Maintain the irrigation system
- ✓ Prune tree limbs so the lowest is between 6' 10' from the ground
- ✓ Remove leaf clutter from roof and yard
- ✓ Mow regularly
- ✓ Remove dead and overhanging branches

- ✓ Store firewood away from the house
- ✓ Don't keep combustible materials under decks or elevated porches
- ✓ Make trellises of non-flammable metal
- ✓ Prevent sparks from entering your house by covering vents with wire mesh no larger than 1/8"
- ✓ Use construction materials that are fire-resistant or non-combustible when possible

### **Action Plan and Assessment Strategy**

The Action Plan and Assessment Strategy portion of the Pike County Wildfire Protection Plan serves to identify roles and responsibilities, funding needs, to set timetables for carrying out identified activities and to measure the plan's effectiveness.

1. Establish biannual meetings between the Mississippi Forestry Commission and the Pike County Volunteer Fire Departments.

<u>Responsibility:</u> Pike County Emergency Management Agency and the Mississippi Forestry Commission

Funding: \$0

Timetable for Completion: Implement Immediately

<u>Expected Outcome:</u> Improved communication and coordination in the areas of firefighting, training, safety and project management

Assessment Timetable: 2–5 years

2. Establish community outreach and education program that would include a mail-out and information on the county website. List specific fire concerns in the area and steps that homeowners can take to reduce ignitability potential. Instruction should be given on how to properly post addresses on homes.

<u>Responsibility:</u> Pike County Emergency Management Agency in coordination with Mississippi Forestry Commission and local Volunteer Fire Departments

<u>Funding:</u> Homeland Security Fire Safety Grant, possible coordination with local utility or county agency for inclusion in regular mail-out

<u>Timetable for Completion</u>: October 2010, Coordinate with Fire Prevention Awareness Month

<u>Expected Outcome:</u> Implementation of Firewise safety measures by homeowners, including an increase in properly assigned and visible residential addressing as well as a decrease in non-compliant residential burns

Assessment Timetable: Winter 2010

3. Maintain and update the grants/funding resource list included in CWPP document.

<u>Responsibility:</u> Pike County Emergency Management Agency and Southwest Mississippi Planning and Development District

Funding: \$0

Timetable for Completion: Yearly

<u>Expected Outcome:</u> Additional grant applications resulting in an increase of grant funds

Assessment Timetable: Review applications v. funding annually

4. Increase law enforcement presence in high fire occurrence areas and issue tickets for violation of burn bans and for careless use of fire.

Responsibility: Pike County Law Enforcement

Funding: \$0

Timetable for Completion: Immediately

Expected Outcome: Increased community awareness of the county's sincerity in stopping wildfires

<u>Assessment Timetable:</u> Annual review of the number of debris burning and incendiary fires in these high occurrence areas

5. Install fire hydrants, increase the number of fire extinguishers, and increase the amount of green space surrounding the five District Barns.

Responsibility: Pike County Board of Supervisors

<u>Funding:</u> Unknown

<u>Timetable for Completion:</u> Immediately

Expected Outcome: Lower the risk of these facilities being impacted by wildfires.

Assessment Timetable: Annual review

6. Maintain, update and redistribute the CWPP maps to all county departments, volunteer fire departments and other organizations utilizing the document.

<u>Responsibility:</u> Pike County Emergency Management Agency, Southwest Mississippi Planning and Development District

Funding: \$0

Timetable for Completion: Yearly

<u>Expected Outcome:</u> Increased awareness of fire activity leading to implementation of action plan in an effort toward reduction of fire incidents

<u>Assessment Timetable:</u> Make any additions or changes to maps on an annual basis and interview other organizations to see if the maps make their role in wildfire prevention more effective

## **Potential Funding Sources**

<ol> <li>Assistance to Firefighters Gran Website: Application Deadline: Program Description:</li> </ol>	t Program www.firegrantsupport.com Spring, 2009 Funding for training, equipment, vehicles, firefighter health and safety program and operations
<ol> <li>Fire Prevention and Safety (FP Website: Application Deadline: Program Description:</li> </ol>	<ul> <li>&amp;S) Grant Program</li> <li>www.firegrantsupport.com</li> <li>Fall, 2009</li> <li>Outreach to high risk target groups including children, seniors and firefighters. Monitor website for further information on eligible activities</li> </ul>
<ol> <li>Staffing for Adequate Fire and Website: Application Deadline: Program Description:</li> </ol>	Emergency Response (SAFER) Grant Program www.firegrantsupport.com Summer, 2009 Funding for the hiring of fire personnel and incentives for volunteer recruitment and retention
<ol> <li>USDA Rural Development Con Website: Application Deadline: Program Description:</li> </ol>	nmunity Facilities Grant Program www.rurdev.usda.gov Contact local USDA Representative Funding for assistance in developing an essential community facility. Funds can be used to construct, enlarge, or improve community facilities for health care, public safety and community and public services.
<ol> <li>U.S. Smokeless Tobacco Com Website: Application Deadline: Program Description:</li> </ol>	pany Polaris Ranger Donation Program www.ustinc.com Unknown Donation of Polaris Ranger 6X6 utility vehicles for firefighting, rescue, police, emergency medical service, and wildlife law enforcement organizations.
<ol> <li>First Responder Institute Webs Website:</li> </ol>	ite www.firstresponder.org

Website:www.firstresponder.orgProgram Description:Provide support to local U.S. fire departments<br/>and emergency service personnel.

 7. Responder Knowledge Base Website Website: www.rkb.mipt.org Program Description: Website contains information on currently available products, standards, training and

grants

 B. Grants Office Website: Program Description:

# www.firegrants.info and www.grantsoffice.com

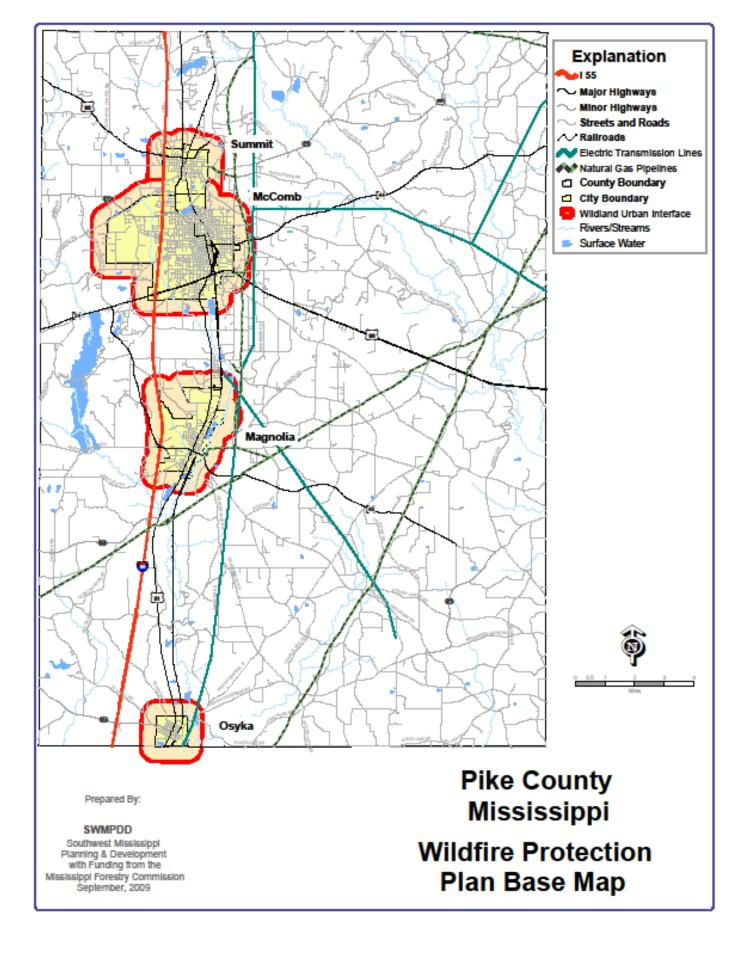
Provides info, tools, and tips to help fire departments be more successful at obtaining funds from the Assistance to Firefighters Grant Program.

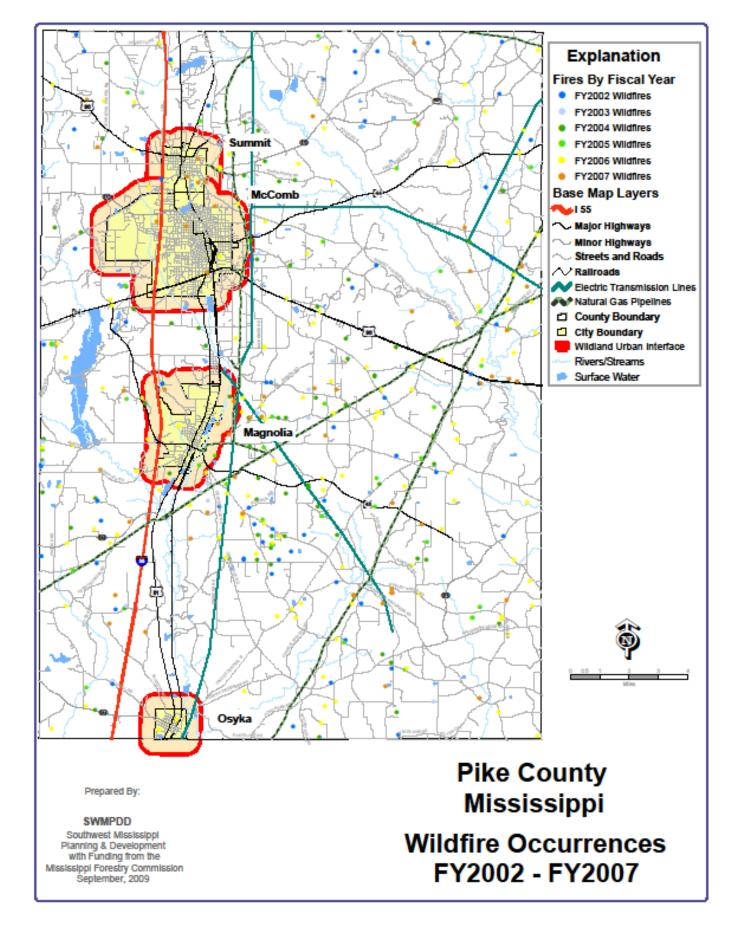
## References

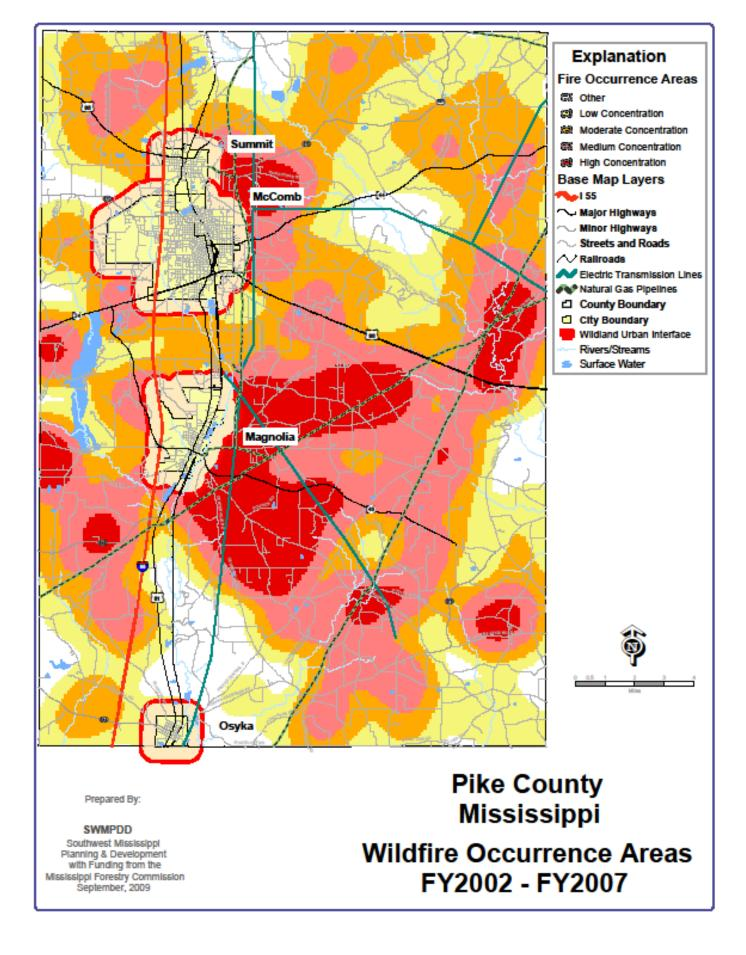
- 1. Southwest Mississippi Multi-Jurisdictional Hazard Mitigation Plan May 2006
- 2. Pike County Comprehensive Emergency Management Plan June 2006
- 4. Firewise Around Your Home brochure <u>www.firewise.org</u>
- 5. USDA Forest Service Preparing a Community Wildfire Protection Plan March 2004

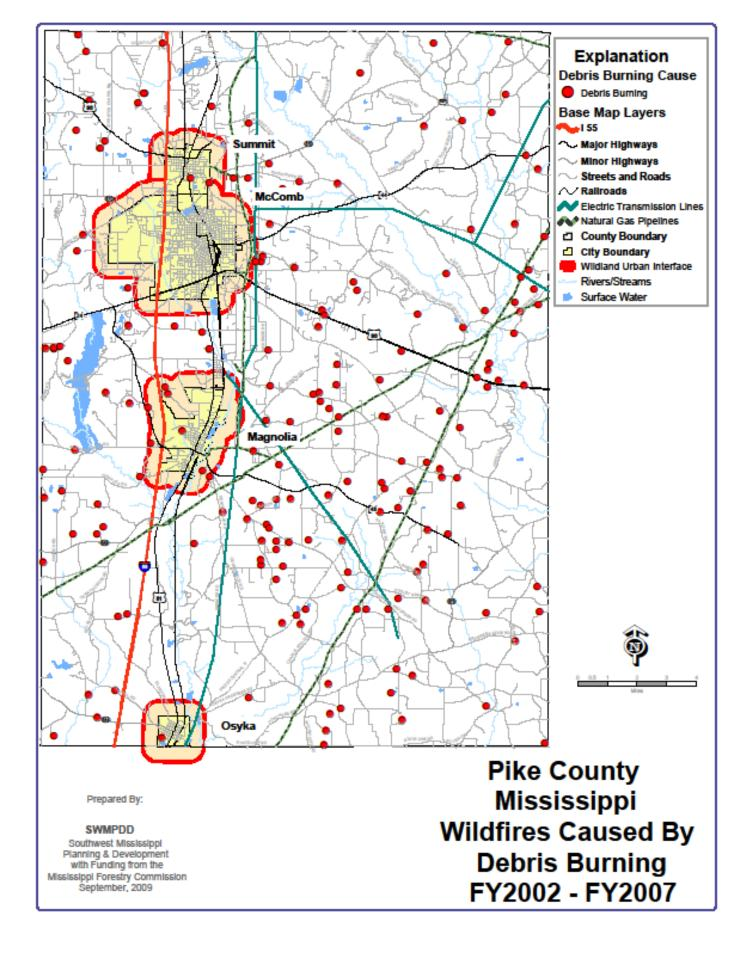
### **Project Contact Information**

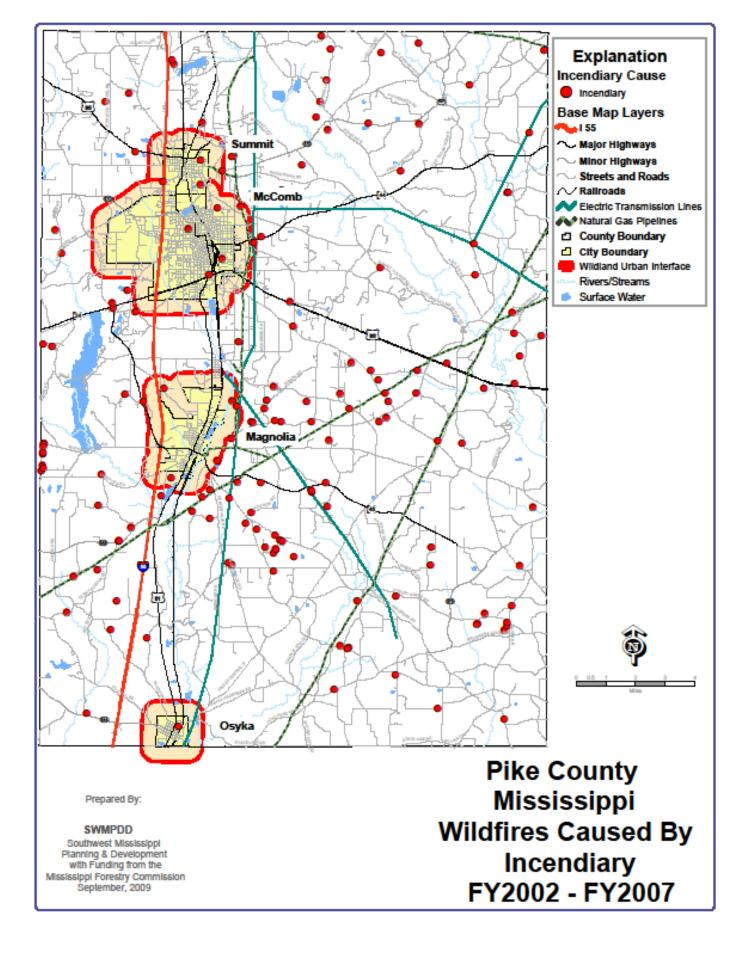
- Pike County Emergency Management 1241 Park Lane Rd McComb, MS 3948 Phone: (601) 684-3564
- 2. Mississippi Forestry Commission 515 County Farm Lane NE Brookhaven, MS 39602 Phone: (601) 833-6621 Fax: (601) 833-2598 www.mfc.state.ms.us
- Southwest Mississippi Planning and Development District 100 South Wall Street Natchez, MS 39120 Phone: (601) 446-6044 Fax: (601) 446-6071 www.swmpdd.com

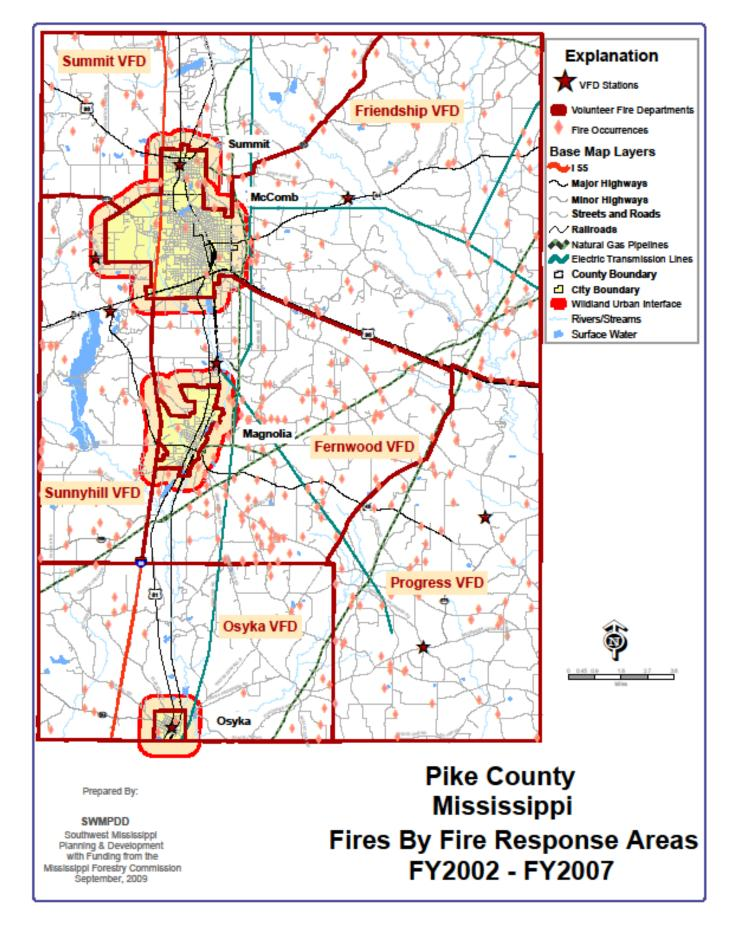


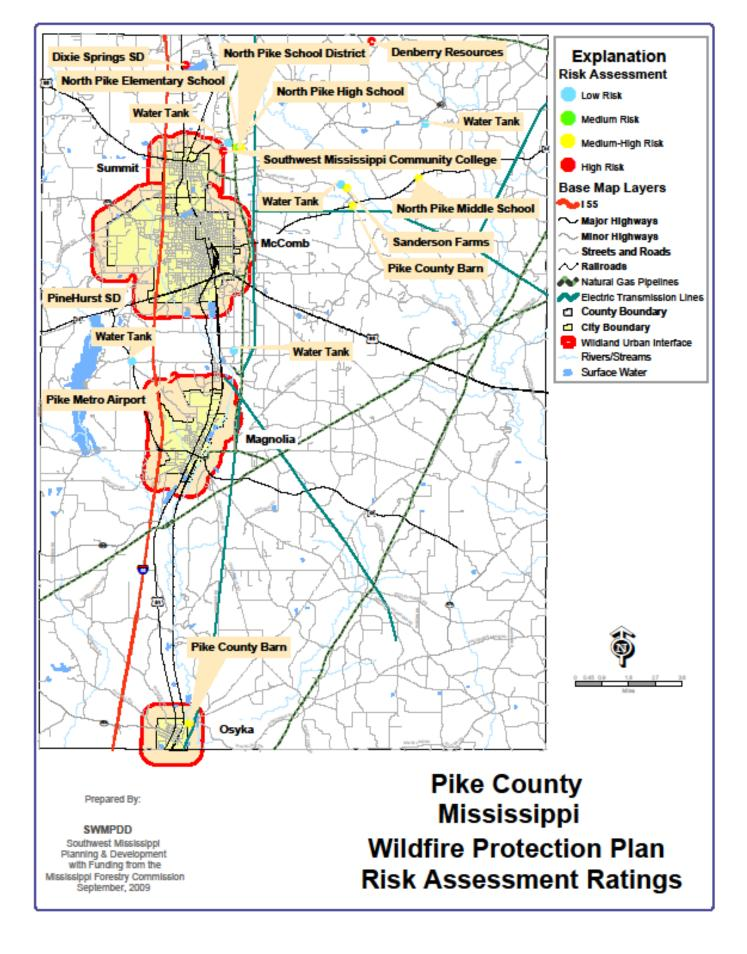


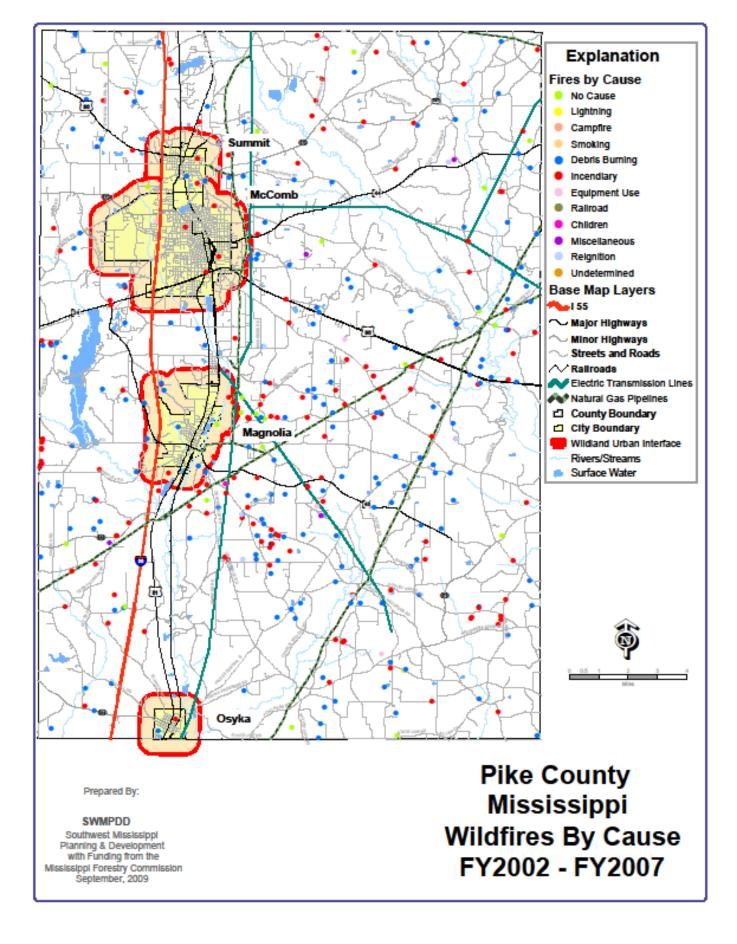


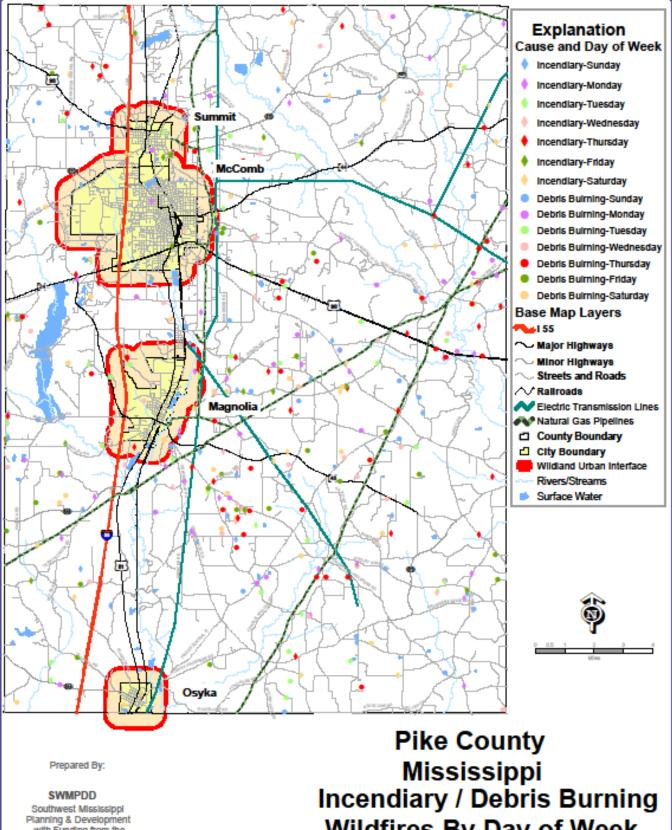




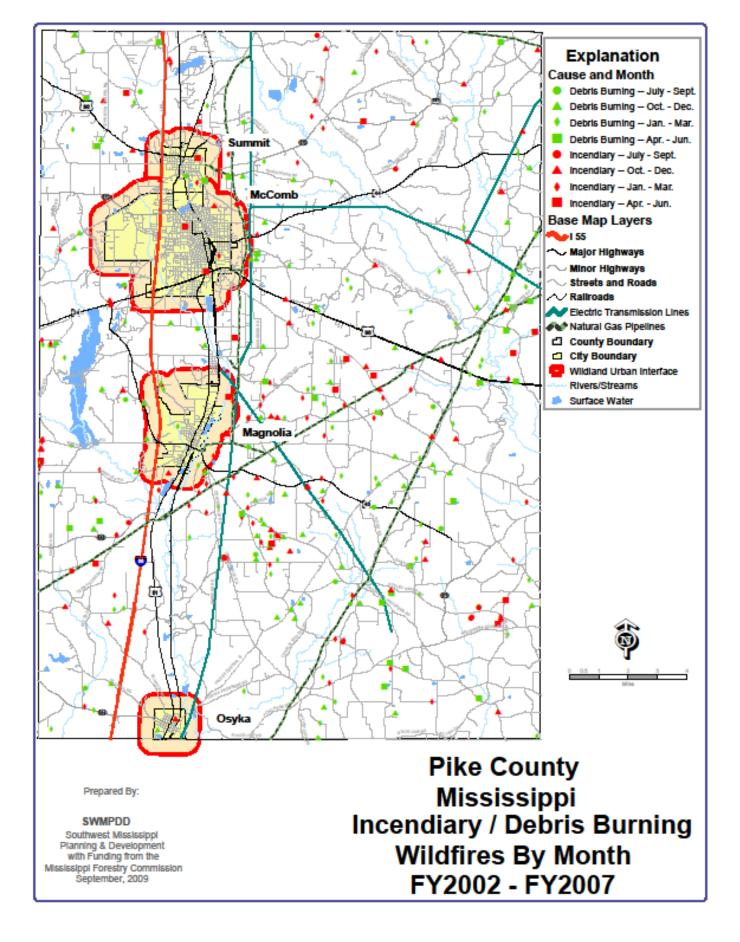


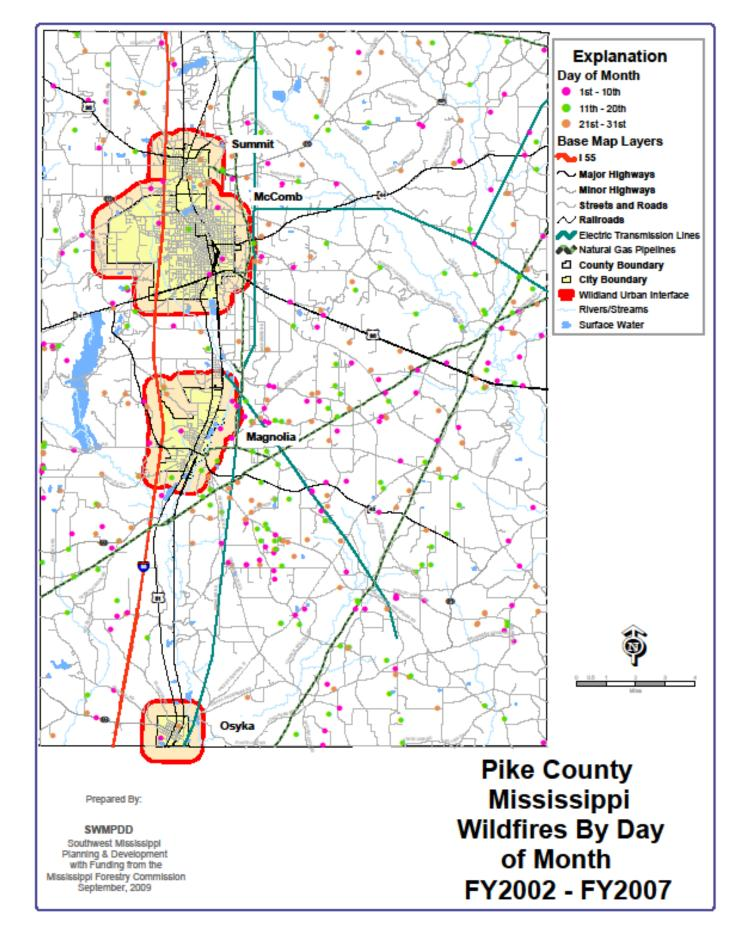


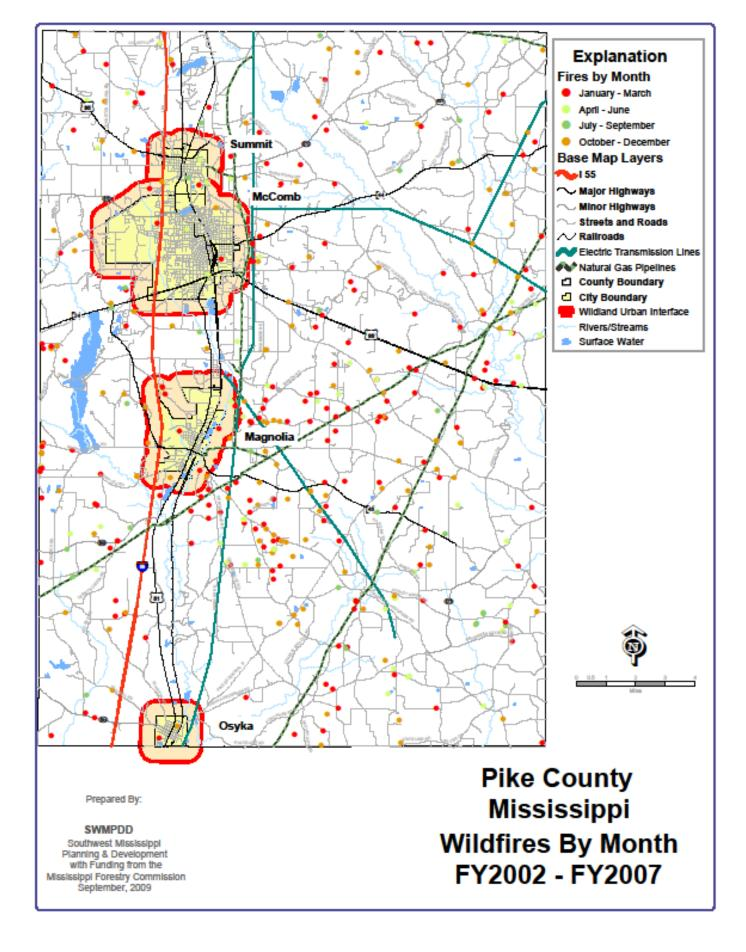


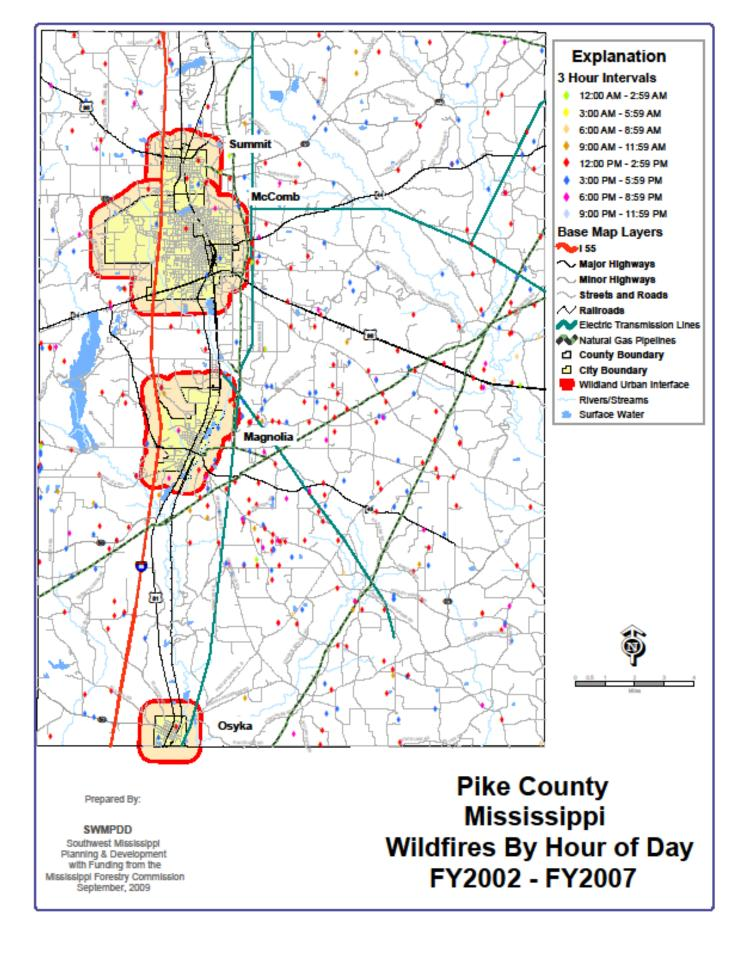


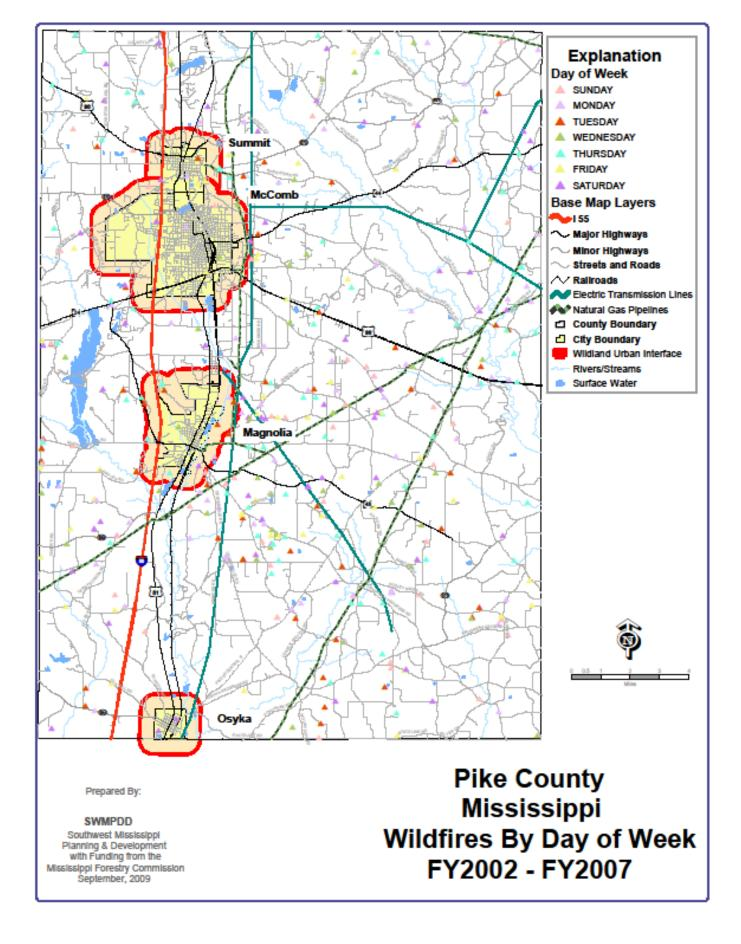
with Funding from the Mississippi Forestry Commission September, 2009 Wildfires By Day of Week FY2002 - FY2007



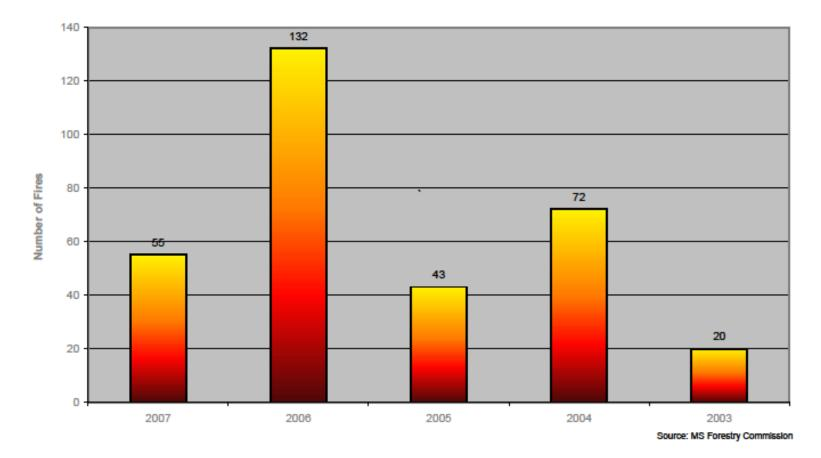




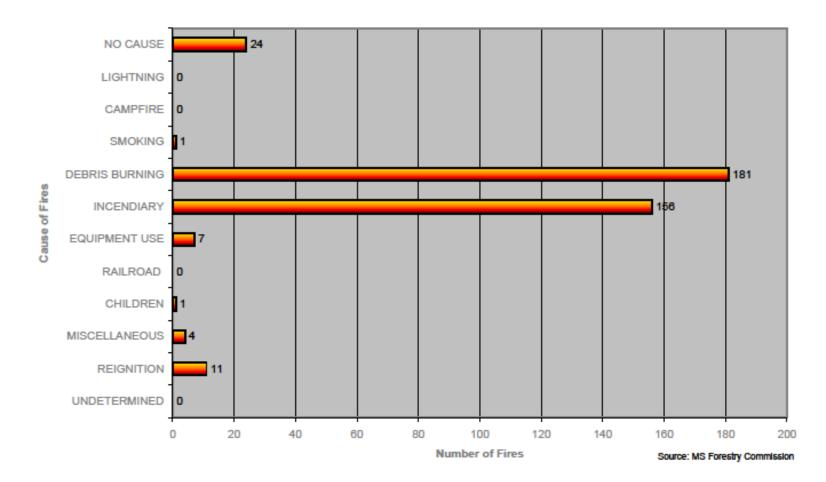




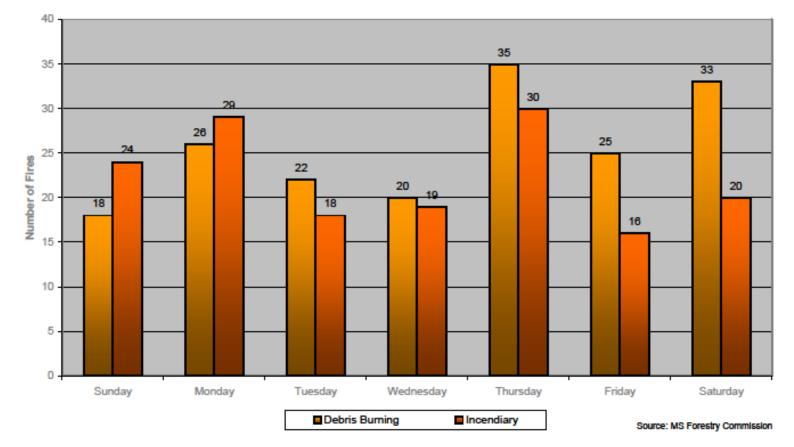
PIKE COUNTY, MISSISSIPPI Fires by Fiscal Year FY 2002 - FY 2007



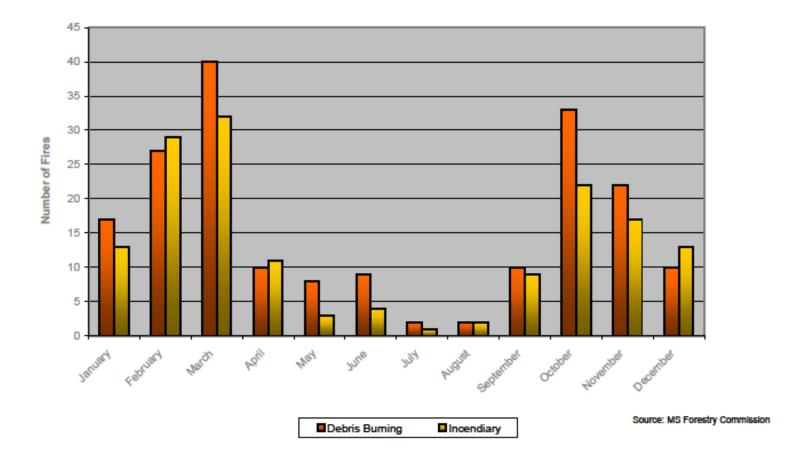
#### PIKE COUNTY, MISSISSIPPI Fires by Cause FY 2002 - FY 2007



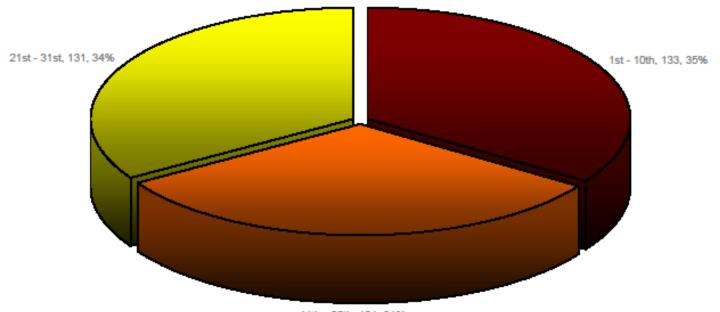
PIKE COUNTY, MISSISSIPPI Debris Burning & Incendiary By Day of Week FY 2002 - FY 2007



PIKE COUNTY, MISSISSIPPI Debris Burning & Incendiary By Month FY 2002 - FY 2007



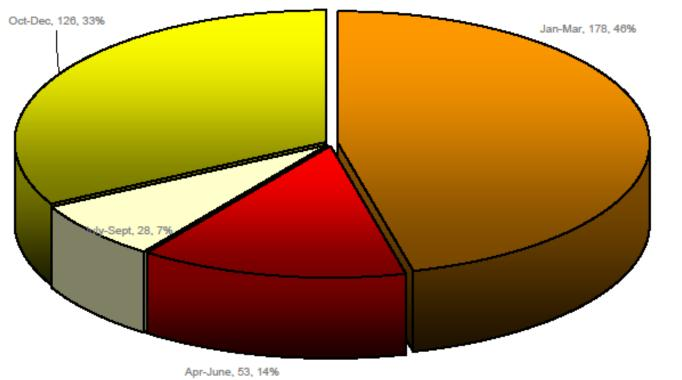
PIKE COUNTY, MISSISSIPPI Fires by Day of Month FY 2002 - FY 2007



11th - 20th, 121, 31%

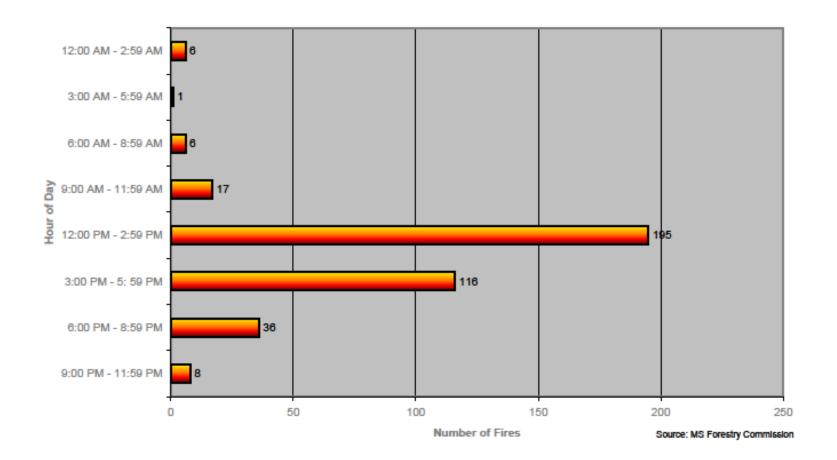
Source: MS Forestry Commission

PIKE COUNTY, MISSISSIPPI Fires by Months FY 2002 - FY 2007



Source: MS Forestry Commission

PIKE COUNTY, MISSISSIPPI Fires by Hour of Day FY 2002 - FY 2007



PIKE COUNTY, MISSISSIPPI Fires by Day of Week FY 2002 - FY 2007

